

City of Doral

RFP No. 2021-11

Adaptive Re-Use Infrastructure Development Design Build Addendum No. 2

Below are questions/ clarifications that were received regarding this project as well as the City's responses. This Addendum is and does become a part of the above-mentioned solicitation. This addendum is issued to modify the subject solicitation as follows:

Please note: This Addendum extends the due date for submittals. Please see revised schedule below.

- 1. Can the field office be a nearby office space instead of a tailer?
 - Yes.
- 2. Is the Contractor responsible for furnishing all office equipment, supplies (for the duration of the contract), etc.?
 - Yes.

If so, can the city provide a list of equipment and supplies required?

- Adequate equipment and supplies to receive EOR and City staff (max 4) for progress meetings, printing revised plans, weekly progress reports, schedules, etc.
- 3. Can the city provide drainage as built?
 - Please see attached.
- 4. Can the city provide available existing as built plans for underground and overhead utilities?
 - The City has no other as built plans than what has already been provided (Storm Drain system ONLY) As such, BD Team must contact all other existing utilities in the area for corresponding information. Soft digs will be a requirement during the design phase to confirm all utility conflicts and existing drainage infrastructure already in place.
- 5. Are there any limits to the number of pages for technical proposal?
 - No.
- 6. Is there a maximum number of roll plots?
 - No.
- 7. Can the city provide the survey for the project limits?
 - Project's limits/boundaries are as described with Section 2. "Bounded by NW 58th Street on the North. NW 87th Avenue on the West, NW 54th Street on the South, and NW 79th Avenue on the East" Survey is to be provided by DB team.



City of Doral

RFP No. 2021-11

Adaptive Re-Use Infrastructure Development Design Build Addendum No. 2

- 8. If survey is not provided, will the city eliminate producing profiles as part of the evaluation?
 - Proposed profiles must be included.
- 9. Is there a maximum number of 11x17 sheets?
 - No.
- 10. As part of the 480 Calendar Day schedule, is this time for construction only or does this include the time for Design and Permitting?
 - 480 days is for Design, Permitting, and Construction.
- 11. Per evaluation criteria, pricing is 30 points. Could you explain how these evaluation points will be calculated.
 - Please refer to section 2.16 Method of Award.
- 12. Can you confirm the anticipated contract execution date of 10/19/21?
 - Anticipated date of 12/22/2021.
- 13. Can you please provide the anticipated City final acceptance construction date?
 - 480 days after NTP.
- 14. What is the city position if both shortlisted firms exceed 4 million maximum construction budgets?
 - The current budget is set at 4 million. You are to submit your most competitive price proposal. At the time of award, the City will proceed in the best interests of the City.
- 15. Would the City be willing to reduce the scope or provide additional funding if both shortlisted firms exceed 4 million construction budgets?
 - The current budget is set at 4 million. You are to submit your most competitive price proposal. At the time of award, the City will proceed in the best interests of the City.
- 16. Are there Bid forms to be used for the price proposal submittal?
 - No. Each firm's price proposal shall include one lump sum cost for all design and construction of the Design-Build Project as defined by the RFP requirements. A reminder that at this point the Technical proposals are due and the Pricing Proposals are due further along in the schedule.
- 17. We have limited staff due to the summer break; would the city consider extending the technical proposal submittal date by 2-4 weeks?
 - Please see updated meetings below. Due Date extension has been issued.



City of Doral

RFP No. 2021-11

Adaptive Re-Use Infrastructure Development Design Build Addendum No. 2

		Technical Proposals due in City of Doral by Tuesday, July 13th, 2021 5:00 PM (EST) Tuesday, July 20 th , 2021 5:00 PM (EST)
7/13/2021 <u>7/20/2021</u>	2	Join the meeting from your computer, tablet or smartphone. https://global.gotomeeting.com/join/789992581
		You can also dial in using your phone. US: +1 (872) 240-3212 Access Code: 789-992-581
		Deadline for Design-Build Firm to "opt out" of Technical Proposal Page Turn meeting. Thursday, July 15 th , 2021 10:00 AM (EST) Thursday, July 22 nd , 2021 10:00 AM (EST)
7/22/2021 7/22/2021	0	Join the meeting from your computer, tablet or smartphone. https://global.gotomeeting.com/join/648940605
		You can also dial in using your phone. US: +1 (786) 535-3211 Access Code: 648-940-605

- 18. Due to some conflicts with other projects and the 4^{th of} July Holiday we would like to request the Technical Proposal deadline be extended one week to 7/20/2021.
 - Please see answer for Question 17.

AS-BUILT CITY OF DORAL BASIN H-8 DRAINAGE

MIAMI DADE COUNTY, FLORIDA

PROJECT LOCATION

NW 587H ST NW 557H ST NW 57/H ST

VICINITY MAP

SHEET INDEX

SHEET NUMBER	DESCRIPTION
G1.01	COVER SHEET
C1.01	N.W. 56TH ST & N.W. 84TH AVE DRAINAGE AS-BUILT PLAN
C1.02	N.W. 56TH ST & N.W. 82ND AVE DRAINAGE AS-BUILT PLAN
C1.03	N.W. 84TH AVE DRAINAGE AS—BUILT PLAN
C1.04	N.W. 82ND AVE DRAINAGE AS-BUILT PLAN

SURVEYOR'S NOTES:

1. THIS IS AN AS-BUILT SURVEY. THIS IS NOT A BOUNDARY SURVEY.

- 2. THIS CERTIFIES THAT THIS AS—BUILT SURVEY, WAS PREPARED UNDER MY SUPERVISION AND THAT THIS SURVEY MEETS THE STANDARDS OF PRACTICE SET FORTH BY THE FLORIDA BOARD OF PROFESSIONAL SURVEYOR AND MAPPERS IN CHAPTER 5J—17.50 THROUGH 5J—17.52 OF THE FLORIDA ADMINISTRATIVE CODE, PURSUANT TO SECTION 472.027 FLORIDA STATUTES.
- 3. THE SURVEY DEPICTED HERE IS COVERED BY PROFESSIONAL LIABILITY INSURANCE.
- 4. ELEVATION HEREON WERE DERIVED FROM MIAMI-DADE COUNTY VERTICAL CONTROL POINTS AS SHOWN AS FOLLOWS:

N-330-R ELEVATION 5.89 (NGVD 1929)

FOINTS AS SHOWN AS FOLLOW

* NAME:

LOCATOR: 3023 W

LOCATION: NW 56TH ST--- 33.3' WEST OF WEST EP

NW 79TH AVE--- 3.5' NORTH OF NORTH EP

DESCRIPTION: PK NAIL AND BRASS WASHER ON TOP OF CATCH BASIN AT NW

CORNER OF INTERSECTION

- 5. ALL ELEVATION REFER TO NATIONAL GEODETIC VERTICAL DATUM
- 6. DATE OF FIELD WORK: SEP/2017.

LEGEND:

© EXIST. CLEAN OUT DRAIN

— EXIST. S

EXIST. CATCH BASIN GRATES

M EXIST. MANHOLE STORM

EXIST. MANHOLE TELEPHONE

先 EXIST. HANDICAP ACCESS RAMPS

EXIST. FIRE HYDRANT

1 EXIST. VALVE SANITARY

EXIST. MANHOLE SANITARY

EXIST. UTILITY PEDESTAL TELEVISION

EXIST. WATER ME

EXIST. MARKER GAS

E EXIST. ELECTRICAL BOX CONDUIT

TSB EXIST. TRAFFIC SIGNAL CONDUIT

EXIST. MONITORING WELL

EXIST. POLE POWER

(CX) EXIST. IRRIGATION CONTROL BOX

EXIST. VALVE GAS

EXIST. MANHOLE ELECTRICITY

EXIST. SPOT LIGHT

(W) EXIST. MANHOLE WATER

EXIST. UTILITY POLE (GUY WIRE FOR TRAFFIC SIGNAL)

EXIST. GUY WIRE ANCHOR

EXIST. TREE

EXIST. PINE

EXIST. PALM

¥ EXIST. SPRINKLER HEAD

----- NEW SEWER LINE

NEW STORM EXFILTRATION LINE

NEW GRATE INLET

• NEW STORM MANHOLE

MILLING & RESURFACING/RECONSTRUCTION

I HEREBY CERTIFY THAT THE AS—BUILT SURVEY OF THE PROPERTY AS DESCRIBED IN THE FOREGOING CAPTION HAS BEEN MADE UNDER MY DIRECTION AND IT IS TRUE AND CORRECT TO THE BEST OF MY KNOWLEDGE, BELIEF AND PROFESSIONAL JUDGEMENT.

CERTIFIED TO: CITY OF DORAL, MIAMI-DADE COUNTY, FL

NOTE:NOT A VALID SURVEY WITHOUT THE SIGNATURE AND ORIGINAL SEAL OF A FLORIDA REGISTERED SURVEYOR AND MAPPER 0 30 6
SCALE: FEET

MPG TECHNICAL GROUP

CERTIFICATE OF AUTH. # LB-6
908 S.W. 141st Avenue
Miami, Florida 33184
Ph. (305) 559-9043 Fax (305)559

DATE

AS-BUILT

CITY OF DORAL

DRK DEPARTMENT 8401 NW 53RD TERRACE, DORAL, FL 33

BY: MICHAEL CAROZZA DATE PROFESSIONAL SURVEYOR AND MAPPER STATE OF FLORIDA, No. 6965

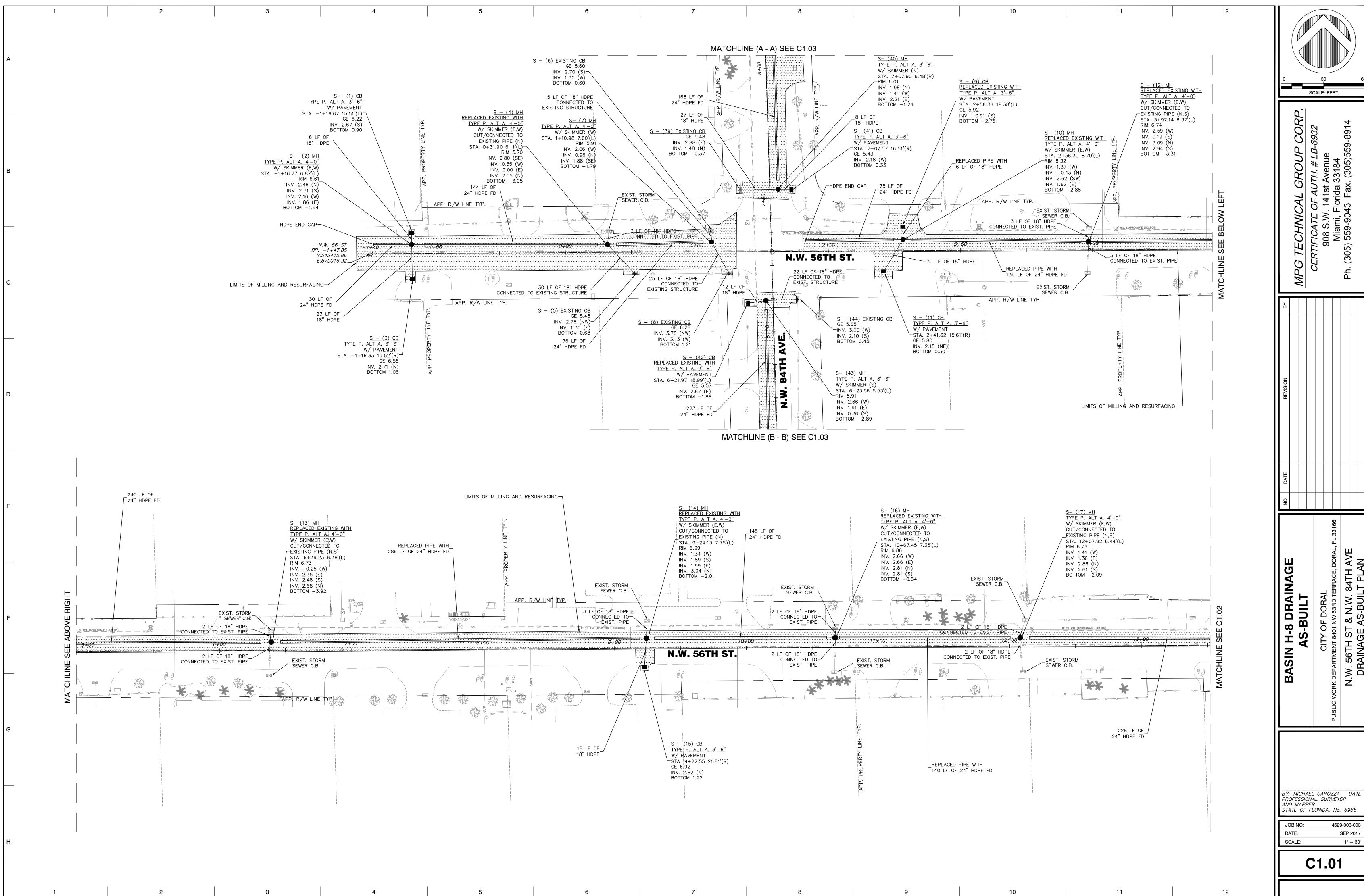
4629-003-003

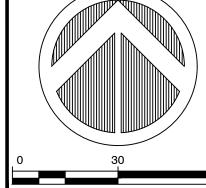
DATE: SEP 2017

SCALE: 1" = 30'

JOB NO:

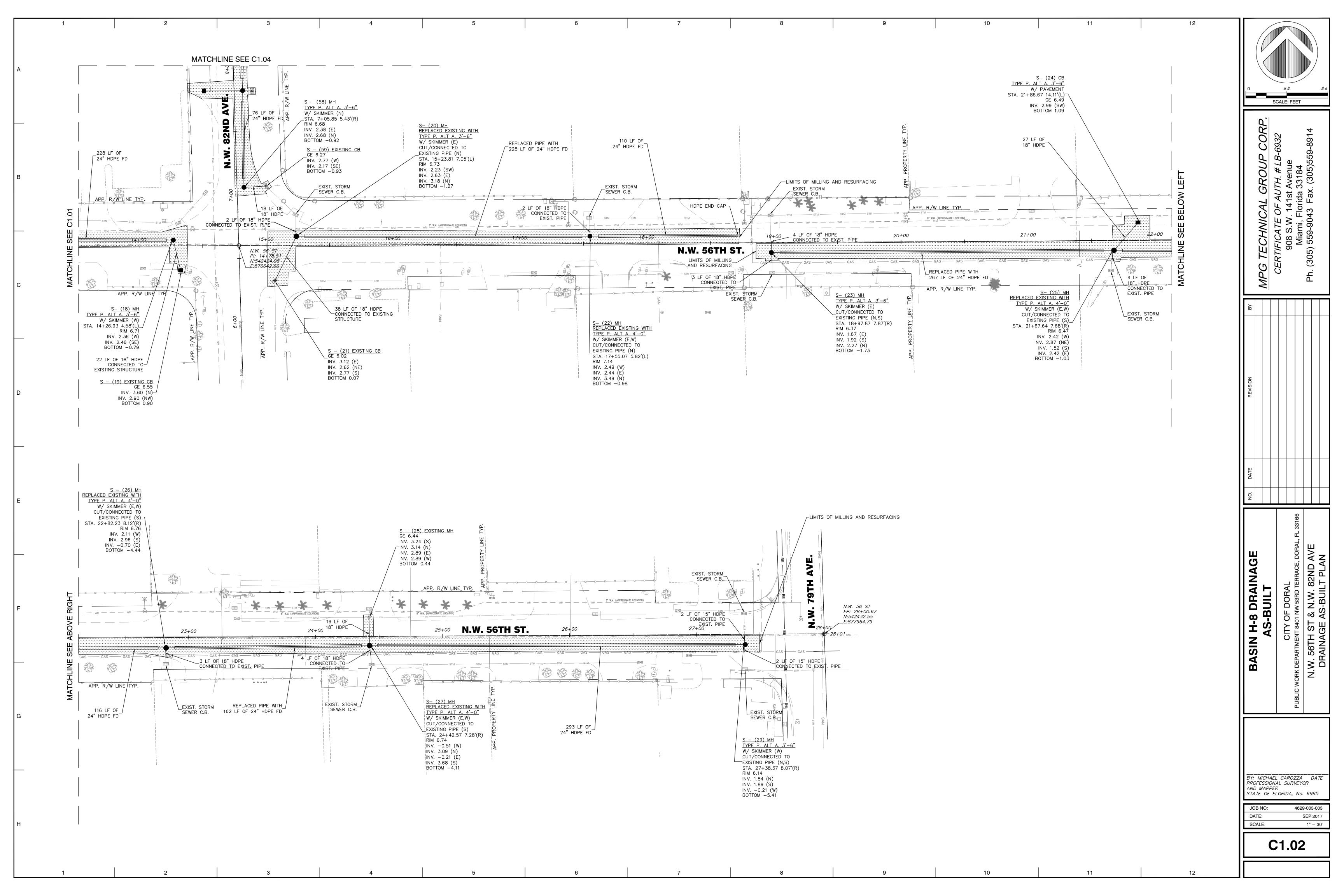
G1.01

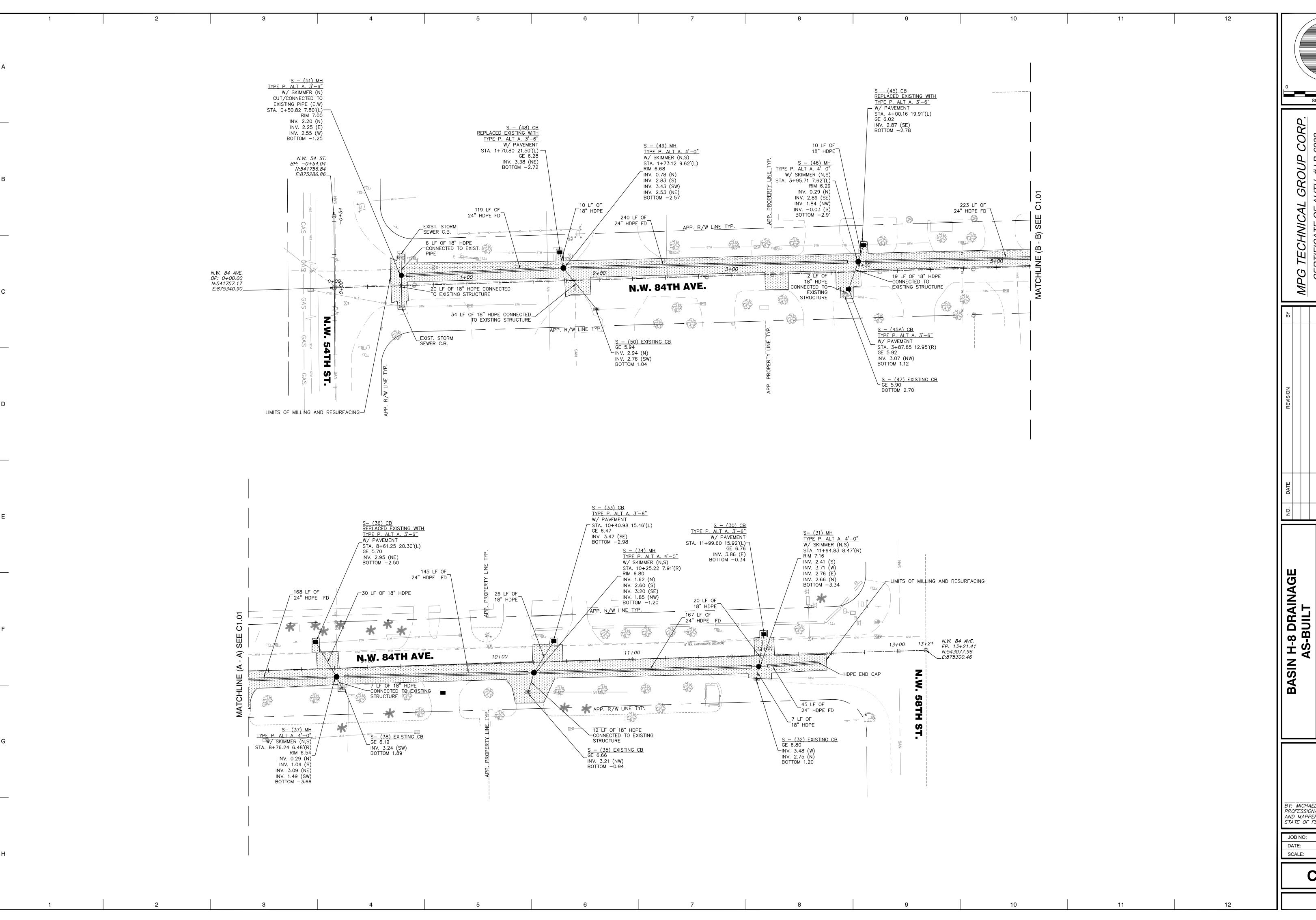




ż

4629-003-003 SEP 2017





SCALE: FEET

BY: MICHAEL CAROZZA DATE PROFESSIONAL SURVEYOR AND MAPPER STATE OF FLORIDA, No. 6965

4629-003-003 SEP 2017

C1.03

