WHEREAS, the obligations and restrictions of the Agreement that apply to Doral Commons have been satisfied;

WHEREAS, the Agreement no longer applies to Doral Commons;

. •

. **N**

WHEREAS, pursuant to Ordinance No. 2012-20 approving the Doral Commons PUD and the First Amended and Restated Master Development Agreement recorded in Official Records Book 28297 at Page 3336 of the Public Records of Miami-Dade County, Florida, the Director of the Planning and Zoning Department is authorized to execute this partial release of the Agreement on behalf of the City; and

WHEREAS, the Director desires to terminate the Agreement with respect to Doral Commons.

NOW, THEREFORE, for and in consideration of the premises hereof and for other good and valuable consideration, the sufficiency of which is hereby acknowledged, the parties do hereby agree as follows:

1. <u>Recitals</u>. The foregoing recitals are true and correct and are hereby incorporated herein by reference. All exhibits to this Partial Release of Settlement Agreement are hereby deemed a part hereof.

2. <u>Release</u>. The Agreement is hereby released and declared of no further legal effect, null and void, and terminated as it applies to Doral Commons and the Clerk of the Circuit Court of Miami-Dade County, Florida, is hereby directed to note the same upon the records.

3. <u>Remaining Property</u>. Except as specifically provided in this Partial Release, all of the terms and conditions of the Agreement shall remain in full force and effect for the remaining portions of the Property.

[Execution Pages Follow]

IN WITNESS WHEREOF, the parties have executed and delivered this Partial Release on this _____ day of ______, 2012.

CITY OF DORAL, FLORIDA, a municipal corporation

By:

Nathan Kogon, Director Department of Planning and Zoning

Approved as to legal sufficiency: Jimmy Morales, City Attorney

STATE OF FLORIDA

SS:

COUNTY OF MIAMI-DADE

21

)

)

The foregoing instrument was acknowledged before me this ______ day of Doral, Florida, a Florida municipal corporation, on behalf of the City. He/she personally appeared before me, is personally known to me, or has produced _______ as identification

[NOTARIAL SEAL]

Marylluvia Resendiz COMMISSION # DD859328 EXPIRES: FEB. 09, 2013 WWW.AARONNOTARY.com

Notary: Print Name:

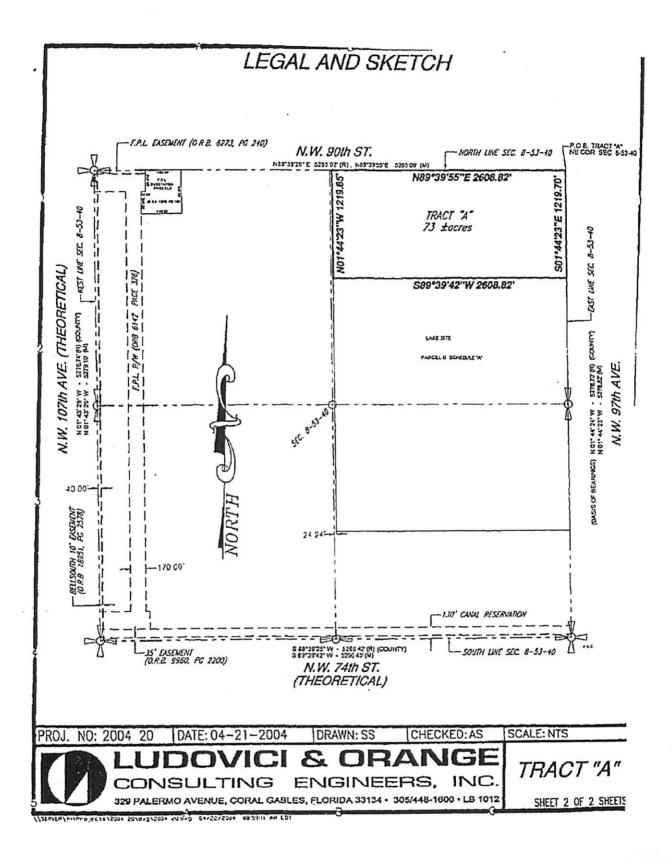
Print Name: <u>Marylluvla Resendiz</u> Notary Public, State of Florida, <u>COMMISSION # DD859328</u> My Commission Expires: <u>WWW,AARONNOTARY.com</u>

EXHIBIT "A"

LEGAL DESCRIPTION OF PROPERTY

LEGAL AND SKETCH SURVEYOR' S NOTES: 1. Bearings are based on the East line of Section 8-53-40 (N01°44'24"W) 2. Not valid without the signature and the original raised seal of a Florida licensed surveyor and mapper. 3. This sketch does not represent a land survey LEGEND: POC Point of Commencement Radius SEC. Section R POB Point of Beginning D Delta O.R.B. Official Record Book POT Point of Termination Length SF Square Feet P.B. Plat Book R/W PG. Right of Way Page LEGAL DESCRIPTION: TRACT "A" A portion of Section 8, Township 53 South, Range 40 East, lying and being in Miami-Dade County, Florida, being more particularly described as follows: Begin at the Northeast corner of Section 8, Township 53 South, Range 40 East, in Miami-Dade County, Florida; thence S01°44'23"E along the East line of said Section 8 for a distance of 1,219.70 feet, thence S89°39'42"W for a distance of 2,608.82 feet; thence N01°44'23"W for a distance of 1,219.85 feet to a point on the North line of said Section 8; thence N89°39'55"E along the North line of said Section 8 for a distance of 2,608.82 feet to the Point of Beginning. SURVEYOR'S CERTIFICATE: I HEREBY CERTIFY: that the LEGAL AND SKETCH of the property described hereon was made under my supervision and that the LEGAL AND SKETCH meets the Minimum Technical Standards set forth by the Florida Board of Professional Land Surveyors and Mappers in Chapter 81G17-8. Florida Administrative Code pursuant to Section 472.027, Florida Statutes. And, that the sketch hereon is true and correct to the best of my knowledge and belief. Subject to notes and notations shown hereon. This sketch does not represent a land survey. Ludovici and Orange Consulting Engineers Inc. L.B. #1012 URO A. SOS ERTIFICA NO. 2629 STATE OF By: Arturo A. Sosa ORID Surveyor and Mapper 2629 SURVEYOR State of Florida SCALE: AS SHOWN DATE: 04-21-2004 CHECKED: AS DRAWN: SS PROJ. NO: 2004 20 TRACT "A" INC. ENGINEERS. CONSULTING 329 PALERMO AVENUE, CORAL GABLES, FLORIDA 33134 - 305/448-1600 - LB 1012 SHEET 1 OF 2 SHEETS

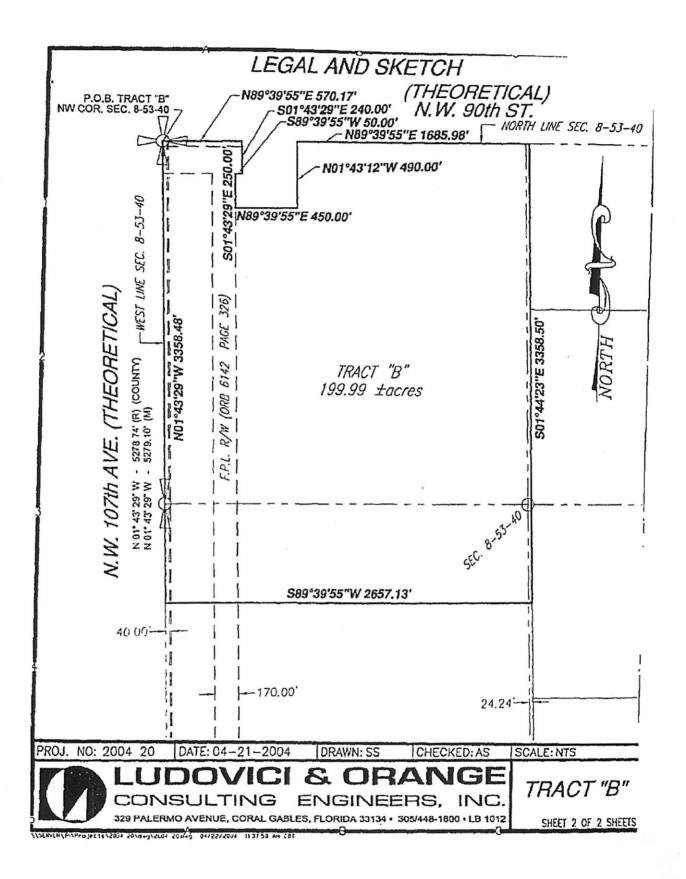
101 MA (6500) 1018155140 614 05 405/0-0185 405/21004 (6000



, t

5.3

LEGAL AND SKETCH SURVEYOR' S NOTES: 1. Bearings are based on the East line of Section 8-53-40 (N01°44'24"W) 2. Not valid without the signature and the original raised seal of a Florida licensed surveyor and mapper. 3. This sketch does not represent a land survey LEGEND; Point of Commencement POC R Radius SEC. Section POB Point of Beginning D Delta O.R.B. Official Record Book POT Point of Termination Length Plat Book Square Feet P.B. SF PG. RAW Page Right of Way LEGAL DESCRIPTION: TRACT "B" A portion of Section 8, Township 53 South, Range 40 East, lying and being in Miami-Dade County, Florida. Being more particularly described as follows: Begin at the NW corner of Section 8, Township 53 South, Range 40 East, in Miami-Dade County, Florida; thence N89°39'55"E along the North line of said Section 8 for a distance of 570.17 feet; thence S01°43'29"E for a distance of 240.00 feet; thence S89°39'55"W for a distance of 50.00 feet; thence S01° 43'29"E for a distance of 250.00 feet; thence N89°39'55"E for a distance of 450.00 feet; thence N01°43'29"W for a distance of 490.00 feet; thence N89°39'55"E along the North line of said Section 8 for a distance of 1685.98 feet; thence S01°44'23"E for a distance of 3358.50 feet; thence S89°39'55"W for a distance of 2657,13 feet to a point on the West line of said Section 8; thence N01°43'30"W along the West line of said section 8 for a distance of 3358.48 feet to the POINT OF BEGINNING. SURVEYOR'S CERTIFICATE: I HEREBY CERTIFY: that the LEGAL AND SKETCH of the property described hereon was made under my supervision and that the LEGAL AND SKETCH meets the Minimum Technical Standards set forth by the Florida Board of Professional Land Surveyors and Mappers in Chapter 61G17-6. Florida Administrative Code pursuant to Section 472.027, Florida Statutes. And, that the sketch hereon is true and correct to the best of my knowledge and belief. Subject to notes and notations shown hereon. This sketch does not represent a land survey. Ludovici and Orange Consulting Engineers Inc. L.B. #1012 RTURO 4. SOS CERTIFICA, NO. 2629 REG STATE OF By: Anturo A. Sosa FLORIDA SURVEYOR AND Surveyor and Mapper 2629 State of Florida SCALE: AS SHOWN PROJ. NO: 2004 20 DATE: 04-21-2004 DRAWN: SS CHECKED: AS TRACT "B" INC. CONSULTING ENGINEERS. 329 PALERMO AVENUE, CORAL GABLES, FLORIDA 33134 • 305/448-1600 • LB 1012 SHEET 1 OF 2 SHEETS 112 HA 66 1011 4002122100 2010-21204 2004 2010 04/22/2004 1121 50 AH EDI



LLUML / HILL UNL

SURVEYOR' S NOTES:

1. Bearings are based on the East line of Section 8-53-40 (N01°44'24"W)

R

D

SF

RAW

2. Not valid without the signature and the original raised seal of a Florida licensed surveyor and mapper.

3. This sketch does not represent a land survey

LEGEND:

 POC
 Point of Commencement

 POB
 Point of Beginning

 POT
 Point of Termination

 P.B.
 Plat Book

 PG.
 Page

Radius Delta Length Square Feet Right of Way SEC. Section O.R.B. Official Record Book

LEGAL DESCRIPTION:

TRACT "C"

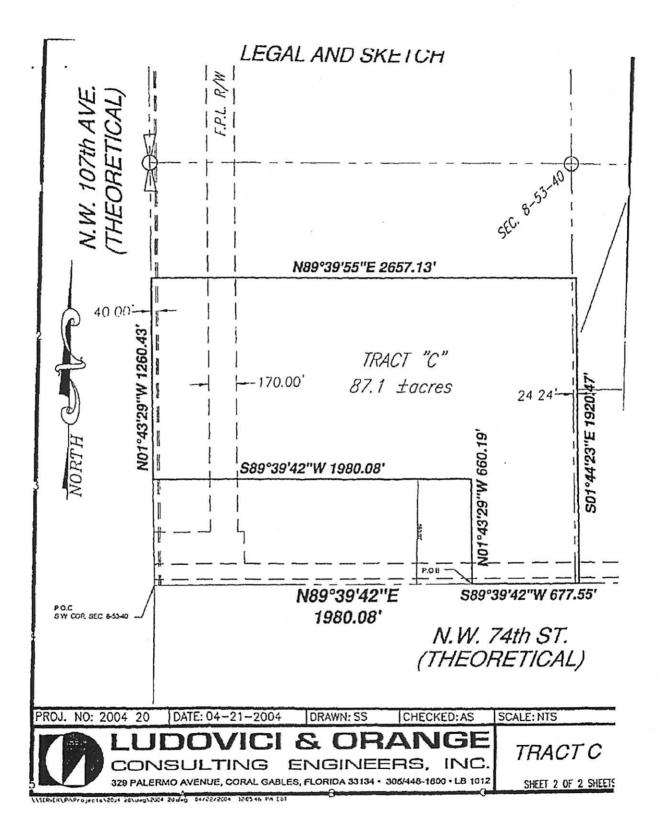
A portion of Section 8, Township 53 South, Range 40 East, lying and being in Miami-Dade County, Florida. Being more particularly described as follows:

Conmence at the SW corner of Section 8, Township 53 South, Range 40 East, in Miami-Dade County, Florida; thence N89°39'42"E along the South line of said Section 8 for a distance of 1,980.08 feet to the POINT OF BEGINNING of the following described parcel of land; thence N01°43'29"W for a distance of 660.19 feet; thence S89°39'42"W for a distance of 1980.08 feet to a point on the West line of said Section 8; thence N01°43'29"W along the West line of said Section 8 for a distance of 1260.43 feet; thence N89°39'55"E for a distance of 2657.13 feet; thence S01°44'23"E for a distance of 1920.47 feet; thence S89°39'42"W for a distance of 677.55 feet to the POINT OF BEGINNING.

SURVEYOR'S CERTIFICATE:

I HEREBY CERTIFY: that the LEGAL AND SKETCH of the property described hereon was made under my supervision and that the LEGAL AND SKETCH meets the Minimum Technical Standards set forth by the Florida Board of Professional Land Surveyors and Mappers in Chapter 61G17-6. Florida Administrative Code pursuant to Section 472.027, Florida Statutes. And, that the sketch hereon is true and correct to the best of my knowledge and belief. Subject to notes and notations shown hereon. This sketch does not represent a land survey. Ludovici and Orange Consulting Engineers Inc. L.B. #1012

	By:	Surveyor a	Iro A. Sosa nd Mapper 2629 te of Florida		E fil	2629 XIE OF ORIDA AD VEYOR AT UNIT
PROJ. NO: 2004	20 DATE: 04-	21-2004	RAWN: SS	CHECKED: AS	SCALE: AS	5 SHOWN
		NG EN	IGINEE	RS, INC	3.] ////	CT "C"
USER-ER P Property 1812004	20.0-9.200- 200- 04/22/2004	1204-20 PH LDI				



LEGAL AND SKETCH

SURVEYOR' S NOTES:

1. Bearings are based on the East line of Section 8-53-40 (N01°44'24"W)

R

D

L

SF

2. Not valid without the signature and the original raised seal of a Florida licensed surveyor and mapper.

3, This sketch does not represent a land survey

LEGEND:

POC	Point of Commencement
POB	Point of Beginning
POT	Point of Termination
P.B.	Plat Book
PG.	Page

Radius Delta Length Square Feet RAW Right of Way SEC. Section O.R.B. Official Record Book

LEGAL DESCRIPTION:

TRACT "D-1"

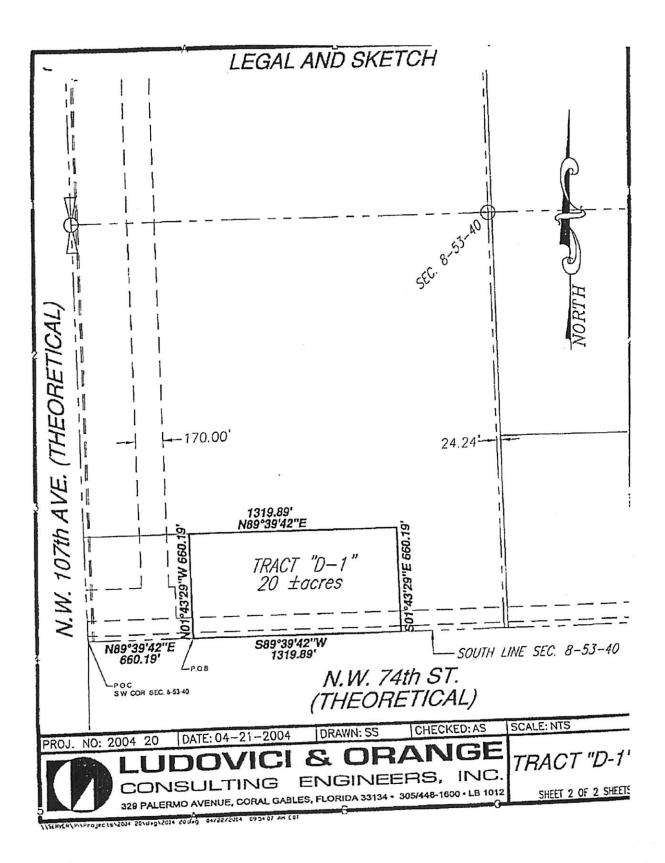
A portion of Section 8, Township 53 South, Range 40 East, lying and being in Miami-Dade County, Florida. Being more particularly described as follows:

Conmence at the SW corner of Section 8, Township 53 South, Range 40 East, in Miami-Dade County, Florida; thence N89°39'42"E along the South line of said Section 8 for a distance of 660.19 feet to the POINT OF BEGINNING; thence N01°43'30"W for a distance of 660.19 feet; thence N89°39'42"E for a distance of 1319.89 feet; thence S01°43'30"E for a distance of 660.19 feet to a point on the South line of said Section 8; thence S89° 39'42"W along the South line of said Section 8 for a distance of 1319.89 feet to the POINT OF BEGINNING.

SURVEYOR'S CERTIFICATE:

I HEREBY CERTIFY: that the LEGAL AND SKETCH of the property described hereon was made under my supervision and that the LEGAL AND SKETCH meets the Minimum Technical Standards set forth by the Florida Board of Professional Land Surveyors and Mappers in Chapter 61G17-6. Florida Administrative Code pursuant to Section 472.027, Florida Statutes. And, that the sketch hereon is true and correct to the best of my knowledge and belief. Subject to notes and notations shown hereon. This sketch does not represent a land survey. Ludovici and Orange Consulting Engineers Inc. L.B. #1012 antinenter a

		ву:s	urveyor and	CA. Sosa Mapper 2629 of Florida			E A L	A. SOUTH	Thursday Sector
PROJ. NO: 2	004 20	DATE: 04-21-200	DA DRA	WN: SS	CHECK	ED:AS	SCALE: AS	SHOWN	
D	CON 329 PALEF	DOVIC ISULTING	ABLES, FLOR	SINCE	n3,	1140.	ľ	7 "D-	
ASCANTH/ In Mico secto		+ 200-0 04/22/2004 1062 53 A.	4 Eat	0					



LEGAL AND SKETCH

SURVEYOR' S NOTES;

1. Bearings are based on the East line of Section 8-53-40 (N01°44'24"W)

R

D

L

RAW

2. Not valid without the signature and the original raised seal of a Florida licensed surveyor and mapper.

3. This sketch does not represent a land survey

LEGEND:

 POC
 Point of Commencement

 POB
 Point of Beginning

 POT
 Point of Termination

 P.B.
 Plat Book

 PG.
 Page

Radius Delta Length Square Feet Right of Way SEC. Section O.R.B. Official Record Book

LEGAL DESCRIPTION:

TRACT "D-2"

A portion of Section 8, Township 53 South, Range 40 East, lying and being in Miami-Dade County, Florida. Being more particularly described as follows:

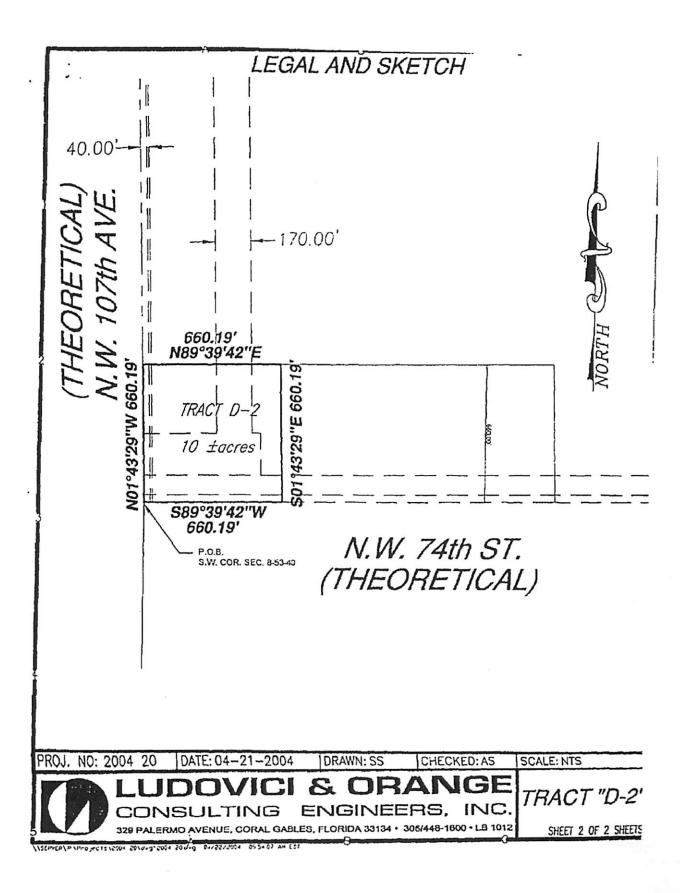
Begin at the Southwest corner of Section 8, Township 53 South, Range 40 East, in Miami-Dade County, Florida; thence N01°43'30"W along the West line of said Section 8 for a distance of 660.19 feet; thence N89°39'42"E for a distance of 660.19 feet; thence S01°43'30"E for a distance of 660.19 feet to a point on the South line of said Section 8; thence S89°39'42"W along said South line of said Section 8 for a distance of 660.19 feet to the POINT OF BEGINNING.

SURVEYOR'S CERTIFICATE:

I HEREBY CERTIFY: that the LEGAL AND SKETCH of the property described hereon was made under my supervision and that the LEGAL AND SKETCH meets the Minimum Technical Standards set forth by the Florida Board of Professional Land Surveyors and Mappers in Chapter 61G17-6. Florida Administrative Code pursuant to Section 472.027, Florida Statutes. And, that the sketch hereon is true and correct to the best of my knowledge and belief. Subject to notes and notations shown hereon. This sketch does not represent a land survey. Ludovici and Orange Consulting Engineers Inc. L.B. #1012

Surveyor a	Tro A. Sosa nd Mapper 2629 le of Florida	NO. 2629 STATE CF FLORIDA NO. 2629
PROJ. NO: 2004 20 DATE: 04-21-2004	RAWN: SS CHECKED	AS SCALE: AS SHOWN
CONSULTING EN	GINEERS, I	SE TRACT "D-2"
329 PALERMO AVENUE, CORAL GABLES, FL	ORIDA 33134 . 305/448-1600 .	LB 1012 SHEET 1 OF 2 SHEETS

115160 H1 P. Property 2010 2010 10 00 04122/2004 1302 33 AH (31



LEGAL AND SKETCH

SURVEYOR' S NOTES:

1. Bearings are based on the East line of Section 8-53-40 (N01°44'24"W)

R

D

L

SF

RAW

2. Not valid without the signature and the original raised seal of a Florida licensed surveyor and mapper.

3. This sketch does not represent a land survey

LEGEND:

 POC
 Point of Commencement

 POB
 Point of Beginning

 POT
 Point of Termination

 P.B.
 Plat Book

 PG.
 Page

Radius Delta Length Square Feet Right of Way

SEC. Section O.R.B. Official Record Book

LEGAL DESCRIPTION:

TRACT "E"

A portion of Section 8, Township 53 South, Range 40 East, lying and being in Miami-Dade County, Florida, being more particularly described as follows:

Begin at the Southeast corner of Section 8, Township 53 South, Range 40 East, in Miami-Dade County, Florida; thence S59°39'42"W along the South line of said Section 8 for a distance of 2,608.82 feet; thence N01°44'23"W for a distance of 1,220.00 feet; thence N89°39'42"E for a distance of 2,608.82 feet to a point on the East line of said Section 8; thence S01°44'23"E along the East line of said Section 8 for a distance of 1,220.00 feet to the Point of Beginning.

SURVEYOR'S CERTIFICATE:

I HEREBY CERTIFY: that the LEGAL AND SKETCH of the property described hereon was made under my supervision and that the LEGAL AND SKETCH meets the Minimum Technical Standards set forth by the Florida Board of Professional Land Surveyors and Mappers in Chapter 61G17-6. Florida Administrative Code pursuant to Section 472.027, Florida Statutes. And, that the sketch hereon is true and correct to the best of my knowledge and belief. Subject to notes and notations shown hereon. This sketch does not represent a land survey. Ludovici and Orange Consulting Engineers Inc. L.B. #1012

	By:	Arturo A. Sosa byor and Mapper 262 State of Fjorida		NO. 2629 STATE OF SURVEYOR AMUM
PROJ. NO: 2004 20 D/	ATE: 04-21-2004	DRAWN: SS	CHECKED: AS	SCALE: AS SHOWN
	OVICI JLTING	ENGINE	ANGE ERS, INC. 305/448-1600 + LB 1012	I IIIIOI L
329 PALERMO			000 +10 1000 - 20 1012	SHEET I OF 2 SHEETS

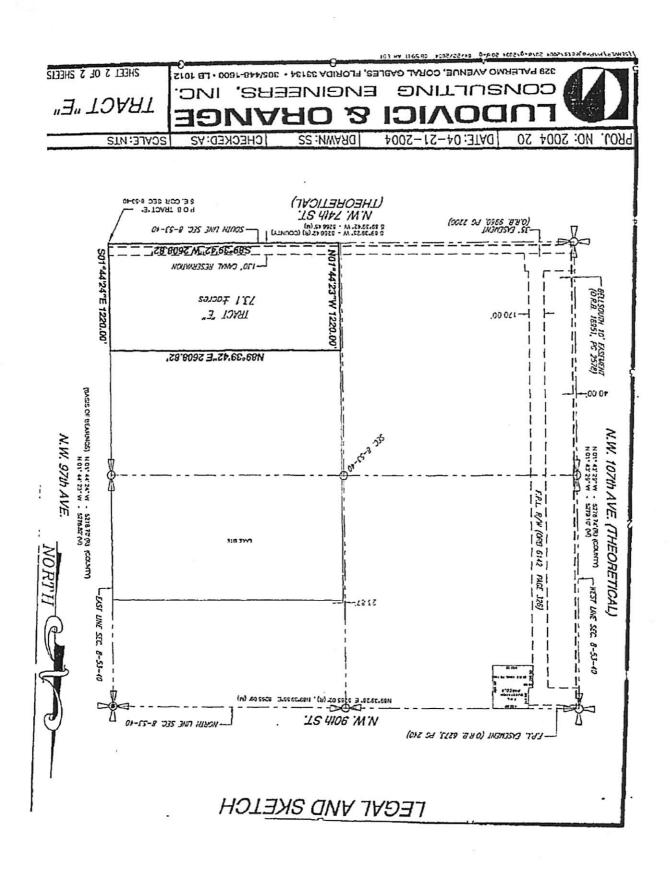


EXHIBIT "B"

Legal Description of Doral Commons:

TRACT 1:

A PORTION OF THE SOUTHEAST ¼ OF SECTION 8, TOWNSHIP 53 SOUTH, RANGE 40 EAST IN MIAMI-DADE COUNTY, FLORIDA, BEING MORE PARTICULARLY DESCRIBED AS FOLLOWS:

COMMENCE AT THE SOUTHEAST CORNER OF THE SOUTHEAST ¼ OF SAID SECTION 8: THENCE S89°39'25"W. AS BASIS OF BEARING ALONG THE SOUTH LINE OF THE SOUTHEAST ¼ OF SAID SECTION 8. FOR A DISTANCE OF 82.54 FEET; THENCE N00°20'35"W FOR A DISTANCE OF 63.00 FEET TO THE POINT OF BEGINNING OF THE FOLLOWING DESCRIBED PARCEL OF LAND: THENCE S89°39'25"W ALONG A LINE 63.00 FEET NORTH OF AND PARALLEL TO THE SOUTH LINE OF THE SOUTHEAST ¼ OF SAID SECTION 8 FOR A DISTANCE OF 167.17 FEET: THENCE N01°44'25"W ALONG A LINE 248.10 FEET WEST OF AND PARALLEL TO THE EAST LINE OF THE SOUTHEAST 1/4 OF SAID SECTION 8 FOR A DISTANCE OF 208.06 FEET: THENCE N89°39'25"E ALONG A LINE 271.00 FEET NORTH OF AND PARALLEL TO THE SOUTH LINE OF THE SOUTHEAST 1/4 OF SAID SECTION 8 FOR A DISTANCE OF 248.17 FEET; THENCE S01°44'25"E ALONG THE EAST LINE OF THE SOUTHEAST ¼ OF SAID SECTION 8 FOR A DISTANCE OF 166.10 FEET THENCE S88°15'35"W FOR A DISTANCE OF 40.00 FEET TO A POINT OF INTERSECTION WITH A NON-TANGENT CURVE. A RADIAL LINE TO SAID POINT BEARS N88°15'35"E; THENCE 63.81 FEET ALONG THE ARC OF A CURVE TO THE RIGHT, SAID CURVE HAVING A RADIUS OF 40.00 FEET AND A CENTRAL ANGLE OF 91°23'50" TO THE POINT OF BEGINNING.

CONTAINING 49,598,S.F., 1.14 ACRES, MORE OR LESS.

LEGAL DESCRIPTION TRACT 2:

A PORTION OF THE SOUTHEAST ¼ OF SECTION 8, TOWNSHIP 53 SOUTH, RANGE 40 EAST IN MIAMI-DADE COUNTY, FLORIDA, BEING MORE PARTICULARLY DESCRIBED AS FOLLOWS:

COMMENCE AT THE SOUTHEAST CORNER OF THE SOUTHEAST ¼ OF SAID SECTION 8; THENCE S89°39'25"W, AS BASIS OF BEARING ALONG THE SOUTH LINE OF THE SOUTHEAST ¼ OF SAID SECTION 8, FOR A DISTANCE OF 249.71 FEET; THENCE N00°20'35"W FOR A DISTANCE OF 63.00 FEET TO THE POINT OF BEGINNING OF THE FOLLOWING DESCRIBED PARCEL OF LAND; THENCE S89°39'25"W ALONG A LINE 63.00 FEET NORTH OF AND PARALLEL TO THE SOUTH LINE OF THE SOUTHEAST ¼ OF SAID SECTION 8 FOR A DISTANCE OF 145.39 FEET; THENCE S88°51'00"W FOR A DISTANCE OF 337.61 FEET TO A POINT OF INTERSECTION WITH A NON-TANGENT CURVE, A RADIAL LINE TO SAID POINT BEARS S00°34'10"W; THENCE 272.23 FEET ALONG THE ARC OF A CURVE TO THE RIGHT, SAID CURVE HAVING A RADIUS OF 7843.50 FEET AND A CENTRAL ANGLE OF 01°59'19" TO A POINT OF INTERSECTION WITH A REVERSE CURVE; THENCE 77.56 FEET ALONG THE ARC OF SAID REVERSE CURVE HAVING A RADIUS OF 7957.25 FEET AND A CENTRAL ANGLE OF 00°33'31"; THENCE N01°44'24"W FOR A DISTANCE OF 657.23 FEET; THENCE N89°39'25"E ALONG A LINE 727.88 FEET NORTH OF AND PARALLEL TO THE SOUTH LINE OF THE SOUTHEAST ¼ OF SAID SECTION 8, FOR A DISTANCE OF 1080.49 FEET; THENCE S 01°44'25"E ALONG THE EAST LINE OF THE SOUTHEAST ¼ OF SAID SECTION 8, FOR A DISTANCE OF 457.02 FEET; THENCE S89°39'25'W ALONG A LINE 271.00 FEET NORTH OF AND PARALLEL TO THE SOUTH LINE OF THE SOUTHEAST ¼ OF SAID SECTION 8, FOR A DISTANCE OF 248.17 FEET; THENCE S01°44'25"E ALONG A LINE 248.10 FEET WEST OF AND PARALLEL TO THE EAST LINE OF THE SOUTHEAST ¼ OF SAID SECTION 8, FOR A DISTANCE OF 248.17 FEET; THENCE S01°44'25"E ALONG A LINE 248.10 FEET WEST OF AND PARALLEL TO THE EAST LINE OF THE SOUTHEAST ¼ OF SAID SECTION 8, FOR A DISTANCE OF 208.06 FEET TO THE POINT OF BEGINNING. CONTAINING 667,383 S.F, 15.32 ACRES, MORE OR LESS.

TRACT 3:

. 1

A PORTION OF THE SOUTHEAST ¼ OF SECTION 8, TOWNSHIP 53 SOUTH, RANGE 40 EAST IN MIAMI-DADE COUNTY, FLORIDA, BEING MORE PARTICULARLY DESCRIBED AS FOLLOWS:

COMMENCE AT THE SOUTH ¼ CORNER OF SAID SECTION 8: THENCE N01°43'57"W, AS BASIS OF BEARING ALONG THE WEST LINE OF THE SOUTHEAST ¼ OF SAID SECTION 8, FOR A DISTANCE OF 296.58 FEET TO THE POINT OF BEGINNING OF THE FOLLOWING DESCRIBED PARCEL OF LAND; THENCE CONTINUE N01°43'57"W ALONG THE WEST LINE OF THE SOUTHEAST ¼ OF SAID SECTION 8, FOR A DISTANCE OF 313.50 FEET; THENCE N89°39'25"E ALONG A LINE 609.90 FEET NORTH OF AND PARALLEL TO THE SOUTH LINE OF THE SOUTHEAST ¼ OF SAID SECTION 8 FOR A DISTANCE OF 1452.64 FEET: THENCE S01°44'24"E FOR A DISTANCE OF 535.75 FEET TO A POINT OF INTERSECTION WITH A NON-TANGENT CURVE. A RADIAL LINE TO SAID POINT BEARS N01°16'43"E; THENCE 225.20 FEET ALONG THE ARC OF A CURVE TO THE LEFT, SAID CURVE HAVING A RADIUS OF 7957.25 FEET AND A CENTRAL ANGLE OF 01°37'18" TO A POINT OF TANGENCY: THENCE S89°39'25'W ALONG A LINE 77.50 FEET NORTH OF AND PARALLEL TO THE SOUTH LINE OF THE SOUTHEAST ¼ OF SAID SECTION 8 FOR A DISTANCE OF 785.57 FEET: THENCE N87°49'35"W FOR A DISTANCE OF 194.27 FEET; THENCE N01°43'57"W ALONG A LINE 248.10 FEET EAST OF AND PARALLEL TO THE WEST LINE OF THE SOUTHEAST ¼ OF SAID SECTION 8, FOR A DISTANCE OF 210.53 FEET; THENCE S89°39'25''W ALONG A LINE 296.50 FEET NORTH OF AND PARALLEL TO THE SOUTH LINE OF THE SOUTHEAST ¼ OF SAID SECTION 8 FOR A DISTANCE OF 248.17 FEET TO THE POINT OF BEGINNING. CONTAINING 718,476 S.F., 16.49 ACRES, MORE OR LESS.

TRACT 4:

A PORTION OF THE SOUTHEAST ¼ OF SECTION 8, TOWNSHIP 53 SOUTH, RANGE 40 EAST IN MIAMI-DADE COUNTY, FLORIDA, BEING MORE PARTICULARLY DESCRIBED AS FOLLOWS:

COMMENCE AT THE SOUTH ¼ CORNER OF SAID SECTION 8; THENCE N01°43'57"W, AS BASIS OF BEARING ALONG THE WEST LINE OF THE SOUTHEAST ¼ OF SAID SECTION 8, FOR A DISTANCE OF 88.52 FEET TO THE POINT OF BEGINNING OF THE FOLLOWING DESCRIBED PARCEL OF LAND: THENCE CONTINUE N01°43'57"W ALONG THE WEST LINE OF THE SOUTHEAST ¼ OF SAID SECTION 8, FOR A DISTANCE OF 208.06 FEET; THENCE N89°39'25"E ALONG A LINE 296.50 FEET NORTH OF AND PARALLEL TO THE SOUTH LINE OF THE SOUTHEAST ¼ OF SAID SECTION 8. FOR A DISTANCE OF 248.17 FEET: THENCE S01°43'57"E ALONG A LINE 248.10 FEET EAST OF AND PARALLEL TO THE WEST LINE OF THE SOUTHEAST ¼ OF SAID SECTION 8. FOR A DISTANCE OF 210.53 FEET: THENCE N87°49'35'W FOR A DISTANCE OF 56.26 FEET: THENCE S89°39'25'W ALONG A LINE 88.5 FEET NORTH OF AND PARALLEL TO THE SOUTH LINE OF THE SOUTHEAST ¼ OF SAID SECTION 8. FOR A DISTANCE OF 192.02 FEET TO THE POINT OF BEGINNING.

CONTAINING 51,689 S.F., 1.19 ACRES, MORE OR LESS.

TRACT 5:

. 1

A PORTION OF THE SOUTHEAST ¼ OF SECTION 8. TOWNSHIP 53 SOUTH, RANGE 40 EAST IN MIAMI-DADE COUNTY, FLORIDA, BEING MORE PARTICULARLY DESCRIBED AS FOLLOWS:

COMMENCE AT THE SOUTH ¼ CORNER OF SAID SECTION 8: THENCE N01°43'57"W. AS BASIS OF BEARING ALONG THE WEST LINE OF THE SOUTHEAST ¼ OF SAID SECTION 8. FOR A DISTANCE OF 610.08 FEET TO THE POINT OF BEGINNING OF THE FOLLOWING DESCRIBED PARCEL OF LAND: THENCE CONTINUE N01°43'57"W ALONG THE WEST LINE OF THE SOUTHEAST ¼ OF SAID SECTION 8, FOR A DISTANCE OF 120.13 FEET THENCE N89°39'25"E FOR A DISTANCE OF 24.29 FEET ; THENCE N01°44'24"W FOR A DISTANCE OF 489.78 FEET; THENCE N89°39'25"E ALONG A LINE 1219.63 FEET NORTH OF AND PARALLEL TO THE SOUTH LINE OF THE SOUTHEAST ¼ OF SAID SECTION 8, FOR A DISTANCE OF 714.24 FEET: THENCE S 01°44'24"E FOR A DISTANCE OF 609.91 FEET: THENCE S89°39'25''W ALONG A LINE 609.90 FEET NORTH OF AND PARALLEL TO THE SOUTH LINE OF THE SOUTHEAST ¼ OF SAID SECTION 8, FOR A DISTANCE OF 738.55 FEET TO THE POINT OF BEGINNING.

CONTAINING 438,409 S.F., 10.06 ACRES, MORE OR LESS.

TRACT 6:

A PORTION OF THE SOUTHWEST ¼ OF SECTION 8, TOWNSHIP 53 SOUTH, RANGE 40 EAST IN MIAMI-DADE COUNTY, FLORIDA, BEING MORE PARTICULARLY DESCRIBED AS FOLLOWS:

COMMENCE AT THE SOUTH 1/4 CORNER OF SAID SECTION 8; THENCE N01°43'57'W, AS BASIS OF BEARING ALONG THE EAST LINE OF THE SOUTHWEST 1/4 OF SAID SECTION 8, FOR A DISTANCE OF 88.52 FEET TO THE POINT OF BEGINNING OF THE FOLLOWING DESCRIBED PARCEL OF LAND; THENCE S89°39'25"W ALONG A LINE 88.50 FEET NORTH OF AND PARALLEL TO THE SOUTH LINE OF THE SOUTHWEST ¼ OF SAID SECTION 8, FOR A DISTANCE OF 247.97 FEET; THENCE N01°43'57'W ALONG A LINE 247.90 FEET WEST OF AND PARALLEL TO THE EAST LINE OF THE SOUTHWEST ¼ OF SAID SECTION 8, FOR A DISTANCE OF 207.76 FEET; THENCE N89°39'25"E ALONG A LINE 296.20 FEET NORTH OF AND PARALLEL TO THE SOUTH LINE OF THE SOUTHWEST 1/4 OF SAID SECTION 8, FOR A DISTANCE OF 247.97 FEET; THENCE S01°43'57"E ALONG THE EAST LINE OF THE SOUTHWEST 1/4 OF SAID SECTION 8, FOR A DISTANCE OF 207.76 FEET TO THE POINT OF BEGINNING.

CONTAINING 51,504 S.F., 1.18 ACRES, MORE OR LESS.

TRACT 7:

A PORTION OF THE SOUTHWEST ¼ OF SECTION 8, TOWNSHIP 53 SOUTH, RANGE 40 EAST IN MIAMI-DADE COUNTY, FLORIDA, BEING MORE PARTICULARLY DESCRIBED AS FOLLOWS:

COMMENCE AT THE SOUTH ¼ CORNER OF SAID SECTION 8; THENCE N01°43'57"W, AS BASIS OF BEARING ALONG THE EAST LINE OF THE SOUTHWEST ¼ OF SAID SECTION 8. FOR A DISTANCE OF 296.28 FEET TO THE POINT OF BEGINNING OF THE FOLLOWING DESCRIBED PARCEL OF LAND: THENCE S89°39'25'W ALONG A LINE 296.19 FEET NORTH OF AND PARALLEL TO THE SOUTH LINE OF THE SOUTHWEST ¼ OF SAID SECTION 8 FOR A DISTANCE OF 247.97 FEET; THENCE S01°43'57"E ALONG A LINE 247.90 FEET WEST OF AND PARALLEL TO THE EAST LINE OF THE SOUTHWEST ¼ OF SAID SECTION 8 FOR A DISTANCE OF 207.76 FEET ; THENCE S89°39'25"W ALONG A LINE 88.50 FEET NORTH OF AND PARALLEL TO THE SOUTH LINE OF THE SOUTHWEST 1/4 OF SAID SECTION 8, FOR A DISTANCE OF 152.70 FEET TO A POINT OF CURVATURE; THENCE 408.05 FEET ALONG THE ARC OF A CURVE TO THE LEFT, SAID CURVE HAVING A RADIUS OF 7863.07 FEET AND A CENTRAL ANGLE OF 02°58'24" TO A POINT OF INTERSECTION WITH A REVERSE CURVE; THENCE 401.37 FEET ALONG THE ARC OF SAID REVERSE CURVE, SAID CURVE HAVING A RADIUS OF 7737.25 FEET AND A CENTRAL ANGLE OF 02°58'20" TO A POINT OF TANGENCY; THENCE N89°05'54"W FOR A DISTANCE OF102.66 FEET: THENCE N01°43'29"W FOR A DISTANCE OF 660.46 FEET; THENCE N89°39'25"E ALONG A LINE 729.99 FEET NORTH OF AND PARALLEL TO THE SOUTH LINE OF THE SOUTHWEST ¼ OF SAID SECTION 8 FOR A DISTANCE OF 1312.73 FEET; THENCE S01°43'57"E ALONG THE EAST LINE OF THE SOUTHWEST ¼ OF SAID SECTION 8 FOR A DISTANCE OF 433.93 FEET; TO THE POINT OF BEGINNING. CONTAINING 801.157 S.F., 18.39 ACRES, MORE OR LESS.

TRACT 8:

A PORTION OF THE SOUTHWEST ¼ OF SECTION 8, TOWNSHIP 53 SOUTH, RANGE 40 EAST IN MIAMI-DADE COUNTY, FLORIDA, BEING MORE PARTICULARLY DESCRIBED AS FOLLOWS:

COMMENCE AT THE SOUTHWEST CORNER OF THE SOUTHWEST ¼ OF SAID SECTION 8; THENCE N01°43'29"W, AS BASIS OF BEARING ALONG THE WEST LINE OF THE SOUTHWEST ¼ OF SAID SECTION 8, FOR A DISTANCE OF 120.55 FEET; THENCE N89°39'25"E FOR A DISTANCE OF 51.52 FEET; THENCE N01°43'29"W ALONG A LINE 51.50 FEET EAST OF AND PARALLEL TO THE WEST LINE OF THE SOUTHWEST ¼ OF SAID SECTION 8, FOR A DISTANCE OF 209.53 FEET; THENCE N89°39'25"E ALONG A LINE 329.99 FEET NORTH OF AND PARALLEL TO THE SOUTH LINE OF THE SOUTHWEST ¼ OF SAID SECTION 8, FOR A DISTANCE OF 298.59 FEET; THENCE N01°43'29"W ALONG A LINE 350.00 FEET EAST OF AND PARALLEL TO THE WEST LINE OF THE SOUTHWEST ¼ OF SAID SECTION 8, FOR A DISTANCE OF 400.11 FEET; THENCE N89°39'25"E ALONG A LINE 729.99 FEET NORTH OF AND PARALLEL TO THE SOUTH LINE OF THE SOUTHWEST ¼ OF SAID SECTION 8, FOR A DISTANCE OF 970.28 FEET; THENCE S01°43'29"E ALONG A LINE 1320.00 FEET EAST OF AND PARALLEL TO THE WEST LINE OF THE SOUTHWEST ¼ OF SAID SECTION 8, FOR A DISTANCE OF 660.46 FEET; THENCE N89°05'54"W FOR A DISTANCE OF 35.44 FEET; THENCE S89°39'25"W ALONG A LINE 70.50 FEET NORTH OF AND PARALLEL TO THE SOUTH LINE OF THE SOUTHWEST ¼ OF SAID SECTION 8, FOR A DISTANCE OF 858.83 FEET; THENCE N77°56'08"W FOR A DISTANCE OF 51.20 FEET; THENCE S89°39'25"W ALONG A LINE 81.50 FEET NORTH OF AND PARALLEL TO THE SOUTH LINE OF THE SOUTHWEST ¼ OF SAID SECTION 8, FOR A DISTANCE OF 285.84 FEET; THENCE N77°56'08"W FOR A DISTANCE OF 51.20 FEET; THENCE S89°39'25"W ALONG A LINE 81.50 FEET NORTH OF AND PARALLEL TO THE SOUTH LINE OF THE SOUTHWEST ¼ OF SAID SECTION 8, FOR A DISTANCE OF 285.84 FEET TO A POINT OF CURVATURE; THENCE 61.87 FEET ALONG THE ARC OF A CURVE TO THE RIGHT, SAID CURVE HAVING A RADIUS OF 40.00 FEET AND A CENTRAL ANGLE OF 88°37'07" TO THE POINT OF BEGINNING. CONTAINING 713,234 S.F, 16.37 ACRES, MORE OR LESS.

TRACT 9:

A PORTION OF THE SOUTHWEST ¼ OF SECTION 8, TOWNSHIP 53 SOUTH, RANGE 40 EAST IN MIAMI-DADE COUNTY, FLORIDA, BEING MORE PARTICULARLY DESCRIBED AS FOLLOWS:

COMMENCE AT THE SOUTHWEST CORNER OF THE SOUTHWEST ¼ OF SAID SECTION 8; THENCE N01°43'29"W, AS BASIS OF BEARING ALONG THE WEST LINE OF THE SOUTHWEST ¼ OF SAID SECTION 8, FOR A DISTANCE OF 530.04 FEET; THENCE N89°39'25"E FOR A DISTANCE OF 51.52 FEET TO THE POINT OF BEGINNING OF THE FOLLOWING DESCRIBED PARCEL OF LAND; THENCE CONTINUE N89°39'25"E ALONG A LINE 529.89 FEET NORTH OF AND PARALLEL TO THE SOUTH LINE OF THE SOUTHWEST ¼ OF SAID SECTION 8 FOR A DISTANCE OF 298.59 FEET; THENCE S01°43'29"E FOR A DISTANCE OF 199.96 FEET; THENCE S89°39'25"W ALONG A LINE 329.99 FEET NORTH OF AND PARALLEL TO THE SOUTH LINE OF THE SOUTHWEST ¼ OF SAID SECTION 8 FOR A DISTANCE OF 298.59 FEET; THENCE N01°43'29"W ALONG A LINE 51.50 FEET EAST OF AND PARALLEL TO THE WEST LINE OF THE SOUTHWEST ¼ OF SAID SECTION 8 FOR A DISTANCE OF 199.96 FEET TO THE POINT OF BEGINNING. CONTAINING 59,687 S.F, 1.37 ACRES, MORE OR LESS.

TRACT 10:

A PORTION OF THE SOUTHWEST ¼ OF SECTION 8, TOWNSHIP 53 SOUTH, RANGE 40 EAST IN MIAMI-DADE COUNTY, FLORIDA, BEING MORE PARTICULARLY DESCRIBED AS FOLLOWS:

COMMENCE AT THE SOUTHWEST CORNER OF THE SOUTHWEST ¼ OF SAID SECTION 8; THENCE N01°43'29"W, AS BASIS OF BEARING ALONG THE WEST LINE OF THE SOUTHWEST ¼ OF SAID SECTION 8, FOR A DISTANCE OF 730.20 FEET; THENCE N89°39'25"E FOR A DISTANCE OF 47.46 FEET TO THE POINT OF BEGINNING OF THE FOLLOWING DESCRIBED PARCEL OF LAND; THENCE CONTINUE N89°39'25"E ALONG A LINE 729.99 FEET NORTH OF AND PARALLEL TO THE SOUTH LINE OF THE SOUTHWEST ¼ OF SAID SECTION 8 FOR A DISTANCE OF 302.64 FEET; THENCE S01°43'29"E ALONG A LINE 350.00 FEET EAST OF AND PARALLEL TO THE WEST LINE OF THE SOUTHWEST ¼ OF SAID SECTION 8 FOR A DISTANCE OF 200.16 FEET; THENCE S89°39'25"W ALONG A LINE 529.89 FEET NORTH OF AND PARALLEL TO THE SOUTH LINE OF THE SOUTHWEST ¼ OF SAID SECTION 8 FOR A DISTANCE OF 298.59 FEET; THENCE N01°43'29'W ALONG A LINE 51.50 FEET EAST OF AND PARALLEL TO THE WEST LINE OF THE SOUTHWEST ¼ OF SAID SECTION 8 FOR A DISTANCE OF 41.60 FEET; THENCE N03°11'19'W FOR A DISTANCE OF 158.71 FEET TO THE POINT OF BEGINNING. CONTAINING 60,068 S.F, 1.38 ACRES, MORE OR LESS.

#11073358_v5

* 8