RESOLUTION No. 12-69

A RESOLUTION OF THE MAYOR AND THE CITY COUNCIL OF THE CITY OF DORAL, FLORIDA APPROVING THE FINAL PLAT FOR GRAND BAY ROADS, GENERALLY LOCATED ON THE SOUTH SIDE OF NW 90TH STREET FROM NW 107TH AVENUE AND NW 102 AVENUE AND THE EAST SIDE OF NW 102 AVENUE FROM NW 90TH STREET TO THEORETICAL NW 88TH STREET, IN THE CITY OF DORAL, MIAMI-DADE COUNTY, FLORIDA; PROVIDING FOR RECORDATION; PROVIDING AN EFFECTIVE DATE

WHEREAS, Flordade LLC., and Grand Bay at Doral Community Development District., ("Applicants"), have requested approval for the Final Plat for Grand Bay Roads, as described in Exhibit "A" attached hereto, generally located on the south side of NW 90th Street from NW 107th Avenue and NW 102 Avenue and the east side of NW 102 Avenue from NW 90th Street to theoretical NW 88th Street, Doral, Florida; and

WHEREAS, this application has been reviewed for compliance with Chapter 28 of the Miami-Dade County Code by staff and a Professional Surveyor and Mapper and has been found to be consistent; and

WHEREAS, on May 30th, 2012 the City Council held a quasi-judicial hearing and received testimony and evidence related to the Application from the Applicant and other persons and found that the proposed final plat meets all applicable regulations and is consistent with the CDMP; and

WHEREAS, after careful review and deliberation, staff has determined that this application has complied with the Code,

NOW, THEREFORE, BE IT RESOLVED BY THE CITY COUNCIL OF THE CITY OF DORAL, FLORIDA THAT: **Section 1**. The foregoing "WHEREAS" clauses are hereby ratified and confirmed as being true and correct and are hereby made a part of this Resolution upon adoption hereof.

<u>Section 2.</u> The City Council of the City of Doral hereby approves the Final Plat for Grand Bay Roads, generally located on the south side of NW 90th Street from NW 107th Avenue and NW 102 Avenue and the east side of NW 102 Avenue from NW 90th Street to theoretical NW 88th Street, Doral, Florida.

Section 3. This Resolution shall be recorded in the Public Records of Dade County, Florida, with the Applicant to pay the costs thereof.

<u>Section 4.</u> This Resolution shall become effective upon its passage and adoption by the City Council.

[Sectional left blank intentionally]

WHEREAS, a motion to approve the Resolution was offered by Vice Mayor DiPietro who moved its adoption. The motion was seconded by Councilmember Boria and upon being put to a vote, the vote was as follows:

Mayor Juan Carlos Bermudez	Yes
Vice Mayor Michael DiPietro	Yes
Councilman Peter Cabrera	Absent
Councilman Luigi Boria	Yes
Councilwoman Ana-Maria Rodriguez	Absent

PASSED AND ADOPTED this 30 day of May, 2012

MUDEZ, MAYOR JUAN CARLO

ATTEST: BARBARA HERRERA, CITY CLERK

APPROVED AS TO FORM AND LEGAL SUFFICIENCY: IORALES, ESQ., CITY ATTORNEY

EXHIBIT "A"

KNOW ALL MEN BY THESE PRESENTS:

That FLORDADE LLC, a Elorida limited liability limited company, and GRAND BAY AT DORAL COMMUNITY DEVELOPMENT DISTRICT, a local unit of special purpose government, has caused to be made the attached plat entitled GRAND BAY ROADS, the same being a subdivision of the following described property:

LEGAL DESCRIPTION:

A portion of Section 8, Township 53 South, Range 40 East, Miami-Dade County, Florida, being more particularly described as follows:

COMMENCE at the Northwest Corner of said Section 8; thence N89°39'28"E, along the North Line of said Section 8, for a distance of 40.01 feet to the POINT OF BEGINNING of the hereinafter described Parcel of Land; thence continue N89'39'28"E, along the last described line for a distance of 2616.18 feet; thence S01°44'24"E for a distance of 1219.62 feet; thence \$89'39'25"W for a distance of 60.02 feet; thence N01°44'24"W for a distance of 1152.28 feet to a point of curvature of a circular curve to the left, concave to the Southwest; thence Northerly, Northwesterly and Westerly along the arc of said curve, having for its elements a radius of 28.00 feet, through a central angle of 88°36'08" for an arc distance of 43.30 feet to a point of tangency; thence S89'39'28"W, along a line 40.00 feet South of and parallel with the North Line of said Section 8, for a distance of 2475.58 feet to a point of curvature of a circular curve to the left, concave to the Southeast; thence Westerly, Southwesterly and Southerly along the arc of said curve, having for its elements a radius of 52.00 feet, through a central angle of 91°22'57" for an arc distance of 82.94 feet: thence N01°43'29"W. along a line 40.00 feet East of and parallel with the West Line of the Northwest 1/4 of said Section 8, for a distance of 93.28 feet to the POINT OF BEGINNING.

MIAMI-DADE COUNTY PLAT RESTRICTIONS:

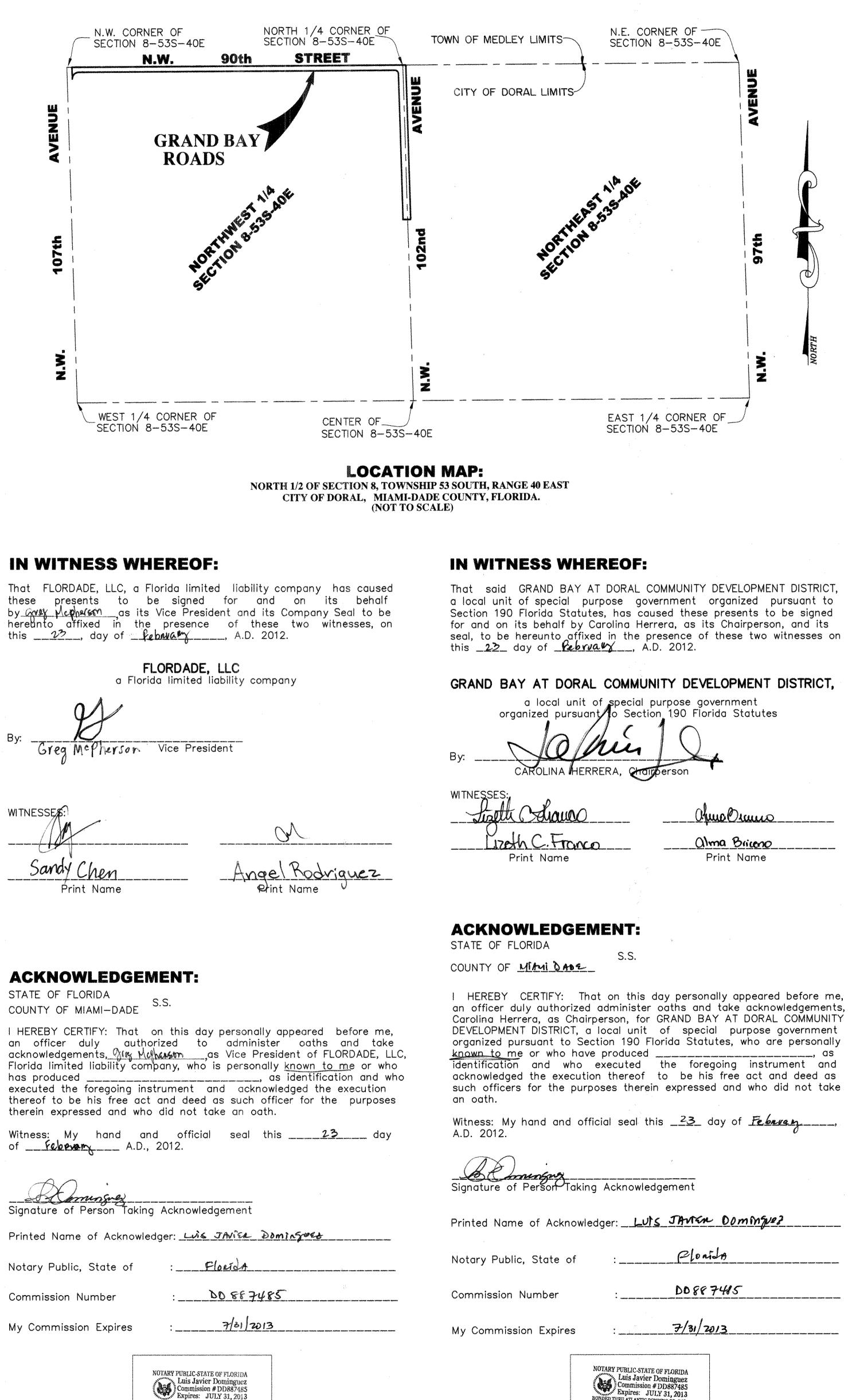
That N.W. 107th Avenue, as shown on the attached plat together with all existing and future planting, trees, shrubbery and fire hydrants thereon are hereby dedicated to the perpetual use of the public for proper purposes, reserving to the dedicators, their successors and/or assigns, thereversion or reversions thereof, whenever discontinued by law.

CITY OF DORAL PLAT RESTRICTIONS:

That N.W. 102nd Avenue, and N.W. 90th Street as shown on the attached plat together with all existing and future planting, trees, shrubbery and fire hydrants thereon are hereby dedicated to the perpetual use of the public for proper purposes, reserving to the dedicators, their successors and/or assigns, the reversion or reversions thereof, whenever discontinued by law.

GRAND BAY ROADS

A SUBDIVISION OF A PORTION OF SECTION 8, TOWNSHIP 53 SOUTH, RANGE 40 EAST, MIAMI-DADE COUNTY, FLORIDA, LYING AND BEING IN THE CITY OF DORAL, MIAMI-DADE COUNTY, FLORIDA.



Notary Seal

ONDED THRU ATLANTIC BONDING CO., INC.

Expires: JULY 31, 2013

Notary Seal

BONDED THRU ATLANTIC BONDING CO., INC.

Ş

CITY OF DORAL APPROVAL:

P.B.

The following Professional Surveyor and Mapper under Contract to the City of Doral, in accordance with Section 177.081 (1) Florida Statutes, has reviewed this Plat, the Tracts and other features, as shown on this plat conform to Chapter 177, part 1, Florida Statutes. Certified this _____ day of _____ A.D., 2012.

PG

FORD, ARMENTEROS & MANUCY, INC.

1950 N.W. 94th AVENUE, 2nd FLOOR

FEBRUARY, 2012

Print Name

DORAL, FLORIDA 33172 PH. (305) 477-6472 FAX (305) 470-2805

SHEET 1 OF 2

Βγ:____ Printed Name:_____ Professional Surveyor and Mapper # _____ State of Florida,

This plat will not result in a reduction in the level of services for the affected public facilities below the level of services provided in the Municipality's comprehensive plan; therefore, it was approved and the foregoing dedications were accepted and approved by Resolution No. ______ passed and adopted by the City of Doral, Miami-Dade County, Florida, this _____ day of _____ A.D., 2012.

Attest City Clerk Mayor

Print Name

MIAMI-DADE COUNTY APPROVALS:

This is to certify that this Plat appears to conform to all of the requirements of Chapter 28 of the Miami-Dade County Code.

This Plat has reviewed by a Professional Surveyor and Mapper employed by Miami-Dade County in accordance with Section 177.081(1) of the Florida Statutes.

Certified this _____ day of _____ A.D., 2012.

Director MIAMI-DADE COUNTY PUBLIC WORKS AND WASTE MANAGEMENT DEPARTMENT

Signed _____, County Engineer

RECORDING STATEMENT:

Filed for Record this _____ day of _____ A.D., 2012, at _____ M., in Book _____ of Plats, at Page _____, of the Public Records of Miami-Dade County, Florida. This Plat complies with the Laws of the State of Florida and Miami-Dade County, Florida.

HARVEY RUVIN, CLERK OF THE CIRCUIT COURT

Deputy Clerk

SURVEYOR'S CERTIFICATE:


I HEREBY CERTIFY: That the attached Plat entitled GRAND BAY ROADS, is a true and correct representation of the and described herein as recently surveyed and platted under my direct supervision; also that the Permanent Reference Monuments were set in accordance with Part I, Chapter 177, of the Laws of the State of Florida.

FORD, ARMENTEROS & MANUCY, INC. LB No. 6557

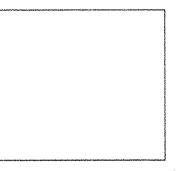
RICARDO RODRIGUEZ, P.S.M., For the Firm Professional Surveyor and Mapper State of Florida, Registration No. 5936 February 22nd, 2012.

GRAND BAY AT DORAL COMMUNITY DEVELOPMENT DISTRICT, a local unit of special

purpose government organized pursuant to Section 190 Florida Statutes Seal



FLORDADE, LLC, a Florida limited liability company Seal



Ricardo Rodriguez Professional Surveyor and Mapper Seal



